

Frontier Sprint

Ste. Genevieve Detail Map



The map below shows the route that the Ozark Run Scenic Byway will take through the historic center of Ste. Genevieve. Approaching from the southeast on US 61, byway drivers turn right on St. Mary's Road, which merges into Main St. This will take them directly to the Ste. Genevieve National Historic Park visitor center, and the heart of the historic district. To continue on the byway toward Farmington, drivers will turn left on Merchant St, left on 4th St, right on Market St, and right on US 61. Drivers traveling in the opposite direction will use Market St. between 4th and Main, since it is a one-way street eastbound.



Points of Interest Inventory

Points of Interest	Miles from byway
Ste. Genevieve National Historic Park	0
Felix Valle House State Historic Site	0
Missouri's National Veterans Memorial	1
National Shrine of Our Lady of the Miraculous Medal	1
Perry County Community Lake	2
Ball Mill Resurgence Natural Area	4
Kaskaskia Bell Memorial (Illinois State Historical Site)	5
Blue Spring Branch Conservation Area	6
Little Whitewater Conservation Area	9
Bollinger Mill State Historic Site	12
Amidon Mem. Conservation Area	17
Tower Rock Natural Area	26









Frontier Sprint

Traveler Services Inventory

Perryville - Hotels

Days Inn

Holiday Inn Express

Quality Inn

Super 8

Willow House B&B

Perryville – Restaurants

Acapulco

Arby's

Beef 'O' Brady's

Burger King

Chin Restaurant

City Tavern

Cone or Cup

Dairy Queen

El Torero Restaurant

Ewald's Bar-B-Q

Five Star China Garden

Galati's Ristorante

Hardee's

Hunt Brothers Pizza

Imo's Pizza

Incredible Edibles

J Street EATS

KFC

Los Primos

Mary Jane Burgers & Brew

McDonald's

Park-Et Restaurant

Pitstop Cafe

Salerno's Pizzeria

Smokin' Double Barrels BBQ

Sonic Drive-In

Subway

Taco Bell

Hunt Brothers Pizza (Patton)

Suzie's Country Kitchen (Patton)

Ste. Genevieve – Restaurants

American Custard Company

Anvil Restaurant & Saloon

Cafe Genevieve

China King

Common Grounds Coffee

House and Cafe

Dairy Queen

Domino's Pizza

El Potosino Mexican

Restaurant

El San Felipe Mexican Grill

Lam's Garden

Luna's Shaved Ice

McDonald's

Mimi's

Old Brick House

Oliver's

Rooted Coffee

Sara's Ice Cream

Sirros

Stella & Me Cafe

Subway

Week's Restaurant

Ste. Genevieve - Hotels

Main Street Inn B&B

Microtel Inn & Suites

The Audubon's: Hotel &

Restaurant

The Inn St. Gemme

Triangle Inn

Wilmar Motel

Campgrounds / RV Parks

Barks Plantation RV Park

Castor River Ranch Campground

Goatey Goat Ranch RV Park &

Campground

Perryville RV Resort by Rjourney

Saline Creek RV Park &

Campground

Tourism Links

Perry County

https://visitperrycounty.com/


Ste. Genevieve

https://visitstegen.com/





Parkland Sprint



Route Details

Begin: Route O at US 61

End: Pilot Knob

Roads: Route O, Route 32, Ste.

Genevieve Ave, Main St, Liberty St, A

St, Columbia St, Route 221

Length: 40 miles

Counties: Ste. Genevieve, St. Francois, Iron Communities: Ste. Genevieve, Farmington,

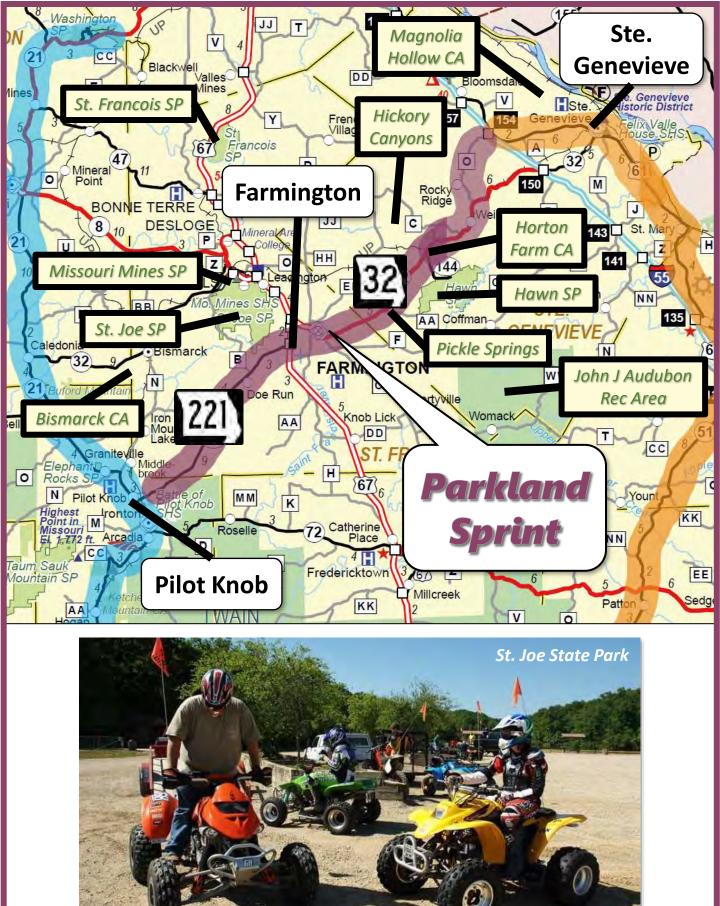
Pilot Knob

The Parkland Sprint provides an important link between key cities, major highways, and big parks. The sprint connects the two historic downtown districts of Ste. Genevieve and Farmington, and continues west to Pilot Knob, intersecting I-55, US 67, and Route 21. Along the way, the sprint passes near some of the largest and most popular Missouri State Parks, including Hawn, St. Joe, and St. Francois.

Farmington is the largest city on the Ozark Run Scenic Byway, and is an ideal base camp for travelers, with major hotel and restaurant chains, plus wineries, boutiques, and unique shops.



Hawn State Park

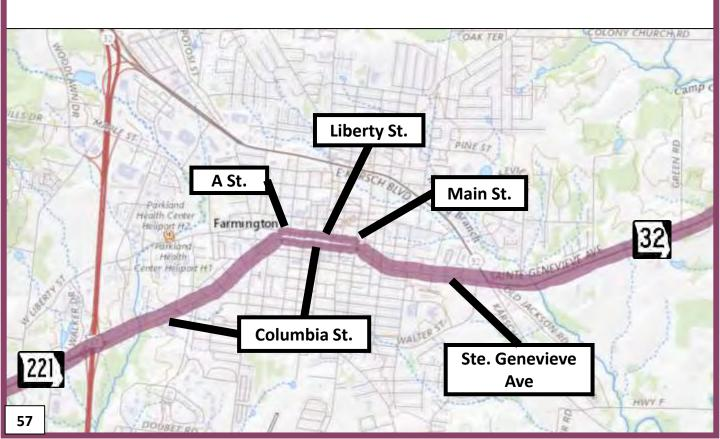


Parkland Sprint

Farmington Detail Map




The map below shows the route that the Ozark Run Scenic Byway will take through the historic center of Farmington. Byway drivers approaching from the east on Route 32 will continue straight on Ste. Genevieve Ave., then use Main St. for one block to access Liberty St. which is one-way westbound. At "A" St, they will travel south one block, then turn right on Columbia St., which becomes Route 221 at the interchange with US 67. Drivers traveling eastbound will stay on Columbia St., which is one-way eastbound, until it merges directly into Ste. Genevieve Ave.



Points of Interest Inventory

Points of Interest	Miles from byway
Horton Farm Conservation Area	0
Pickle Springs Natural Area	2
St. Joe State Park	2
Hawn State Park	4
Hickory Canyons Natural Area	5
Missouri Mines State Historic Site	8
Magnolia Hollow Conservation Area	9
Bismarck Conservation Area	10
St. Francois State Park	16
John J Audubon Recreation Area	19





Parkland Sprint

Traveler Services Inventory

Farmington - Hotels

Crown Pointe Lodge

Hampton Inn

Holiday Inn Express

Quality Inn

Super 8

SureStay Plus

Other Services

Motel 6 (Bonne Terre)

Super 8 (Bonne Terre)

Fort Davidson Hotel (Pilot Knob)

Midway Bar & Grill (New

Offenburg)

Tourism Links

Farmington

https://discoverfarmingtonmo.com

Farmington – Restaurants

12 West Bar and Grill

A&W

Applebee's

Arby's

BOGO Sandwiches

Buffalo Wild Wings

Burger King

Captain D's

Casa Sol

Catfish Kettle Restaurant

Cici's Pizza

Colton's Steak House & Grill

Columbia Street Mercantile

Culver's

Cuzzin's Sports Bar and Grill

Dairy Queen

Dexter BBQ

El Tapatio

First Wok

Ho Wah Chinese Restaurant

Huddle House

Hunt's Dairy Bar

Imo's Pizza

Jack in the Box

Jimmy John's

KFC

Little Caesars Pizza

Long John Silver's

McDonald's

O-SAKI Express

Pad Thai Kitchen

Panera

Pasta House Co.

Pizza Hut

QDoba

Rally's

Redemption Pizza

Sakaya

Scooter's Coffee

Shogun

Si Senor Mex-Mex Bar and Grill

Sonic Drive-In

Spokes Pub & Grill

Starbucks

Steak n Shake

Stix & Steins

Sugarfire Smoke House

Taco Bell

The Factory Diner

The Factory Diner 2

The Old Mine Crab House Bar &

Grill

The Old no. 102 Tap House

Twins BBQ and Grill

White Castle

